
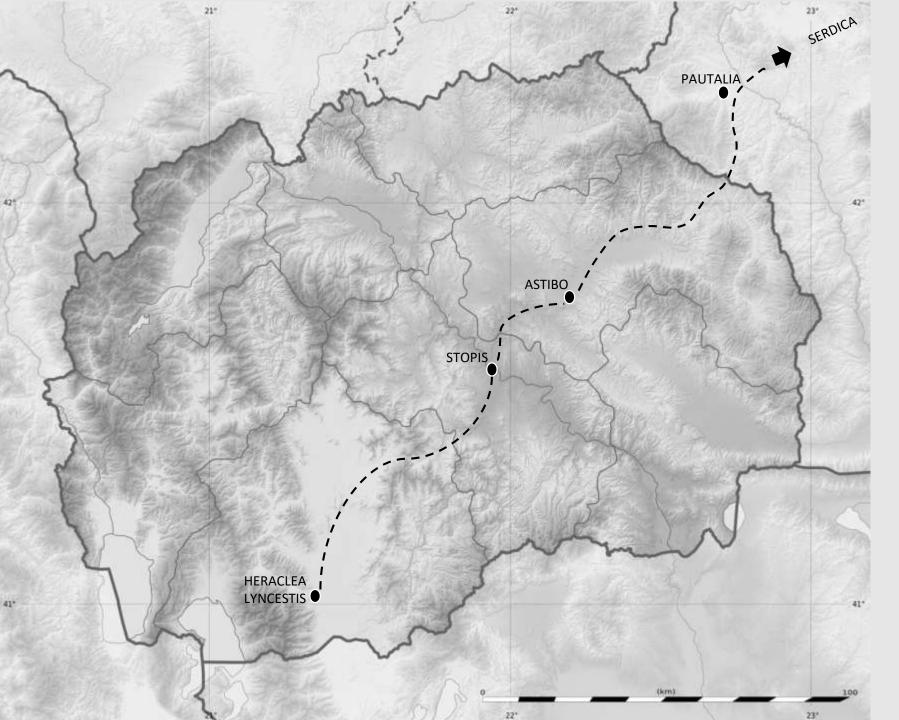
Trajče Nacev Darko Stojanovski

#### THE ECONOMY OF THE BREGALNICA BASIN DURING THE ROMAN PERIOD AND THE LATE ANTIQUITY





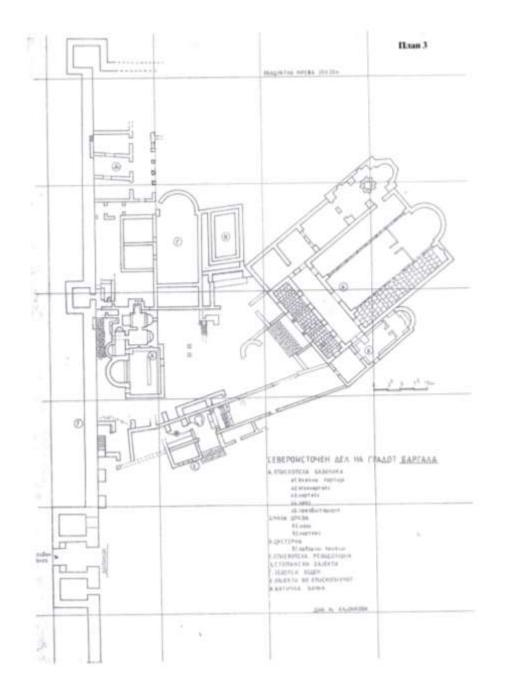
10 km



DIAGONAL ROAD FROM HERACLEA LYNCESTIS TO SERDICA, CONECTING VIA EGNATIA WITH VIA MILITARIS

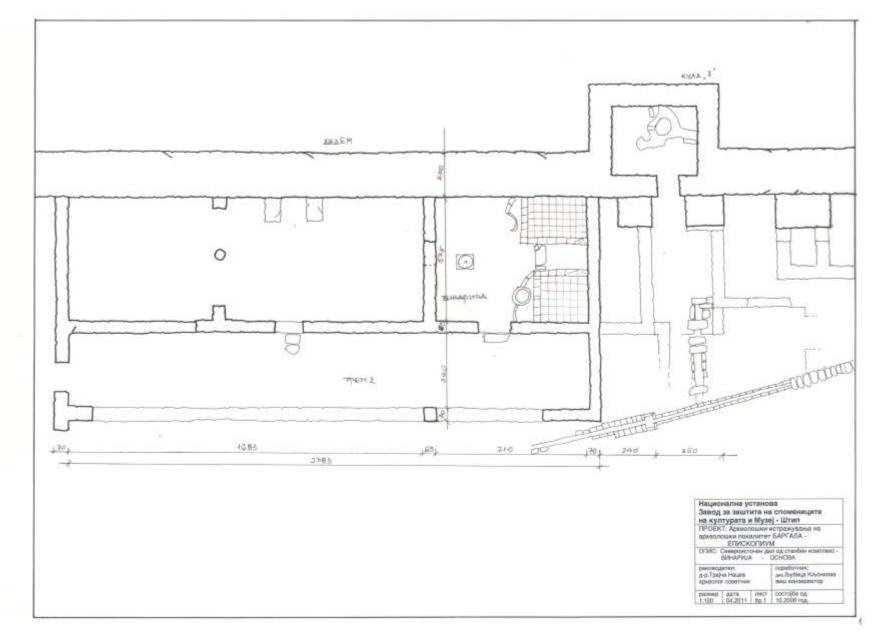
#### BARGALA plan and satellite image





## The Episcopium of Bargala

#### The winery of Bargala

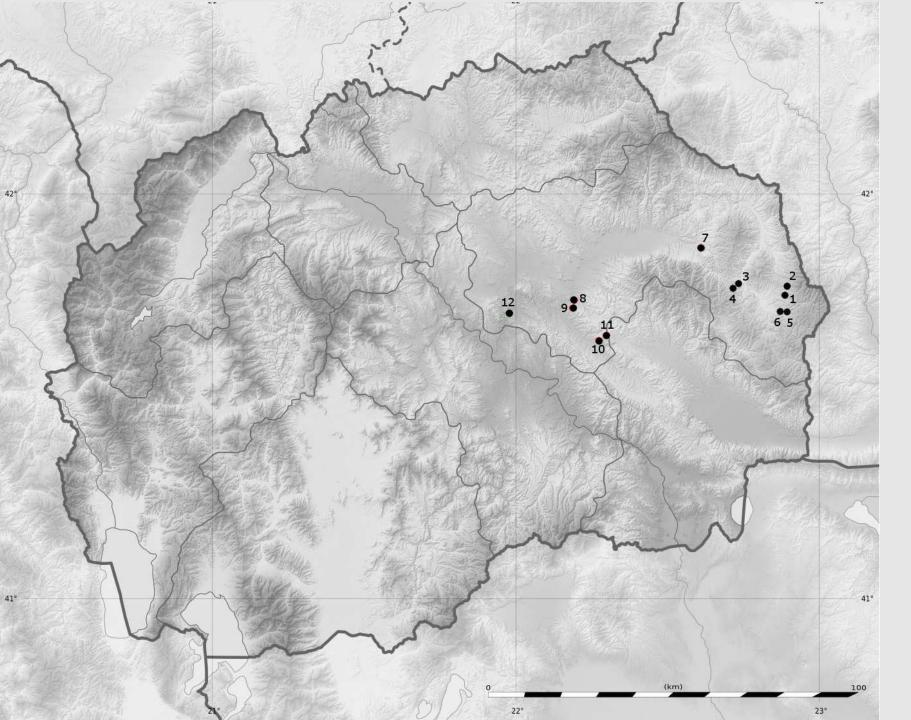


## Wine presses of Bargala

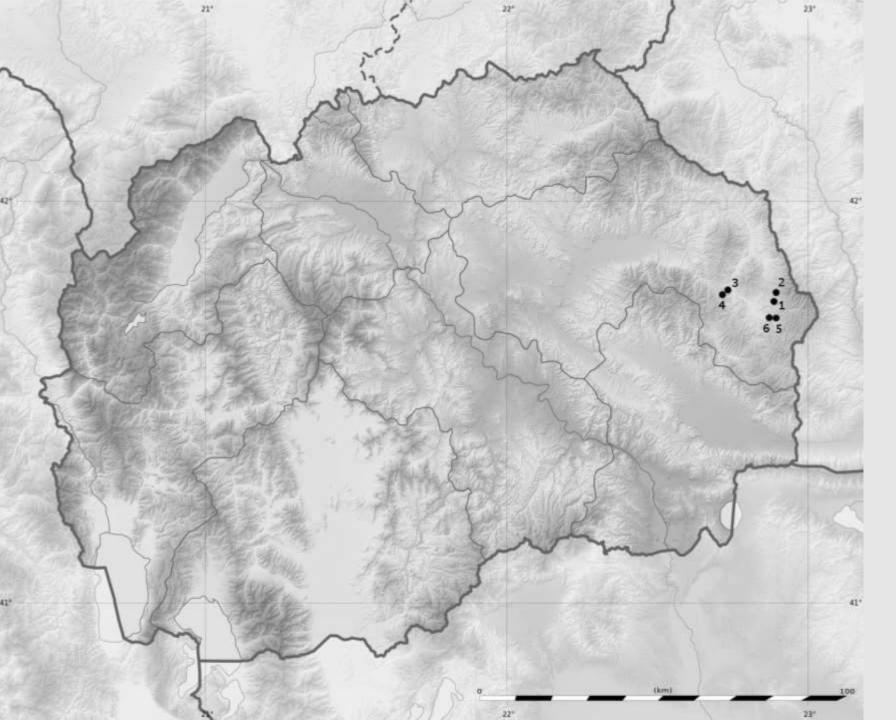




# The room for storing wine




## Metallurgy in the Bregalnica valley



Metallurgy in the Upper Bregalnica valley (Maleševo):

Vo Reka
 Rakovec
 Žguri
 Šumutnica
 Gradište
 Kovačilnica

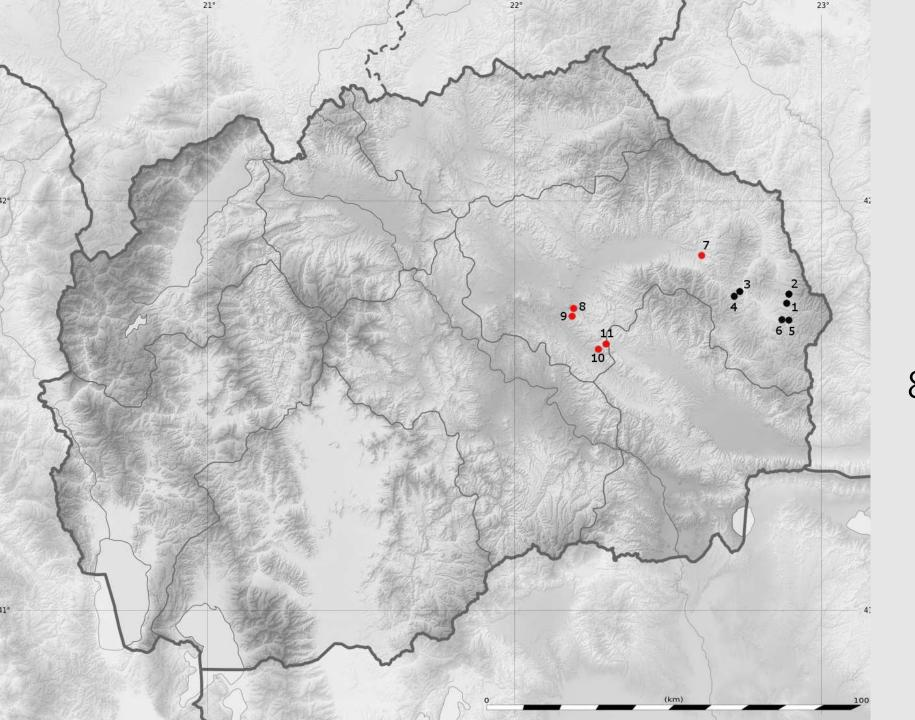
## Archaeological site Vo Rekata, near Pehčevo



Archaeological site Gradište



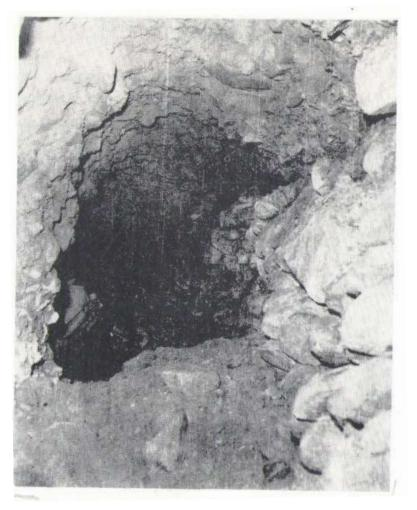
## Archaeological site Kovačilnica

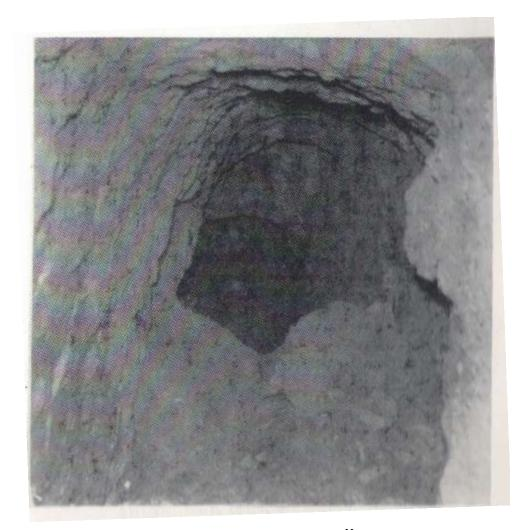


Metalurgy in the Middle Bregalnica valley:

7. Pekljani
8. Shopping Centre, Štip
9. Klisura, Štip
10. Vrčva
11. Damjan

## Mining galleries from Central Bregalnica basin





Raška, Pekljani

Shopping Center, Štip

## Klisura site, near Štip

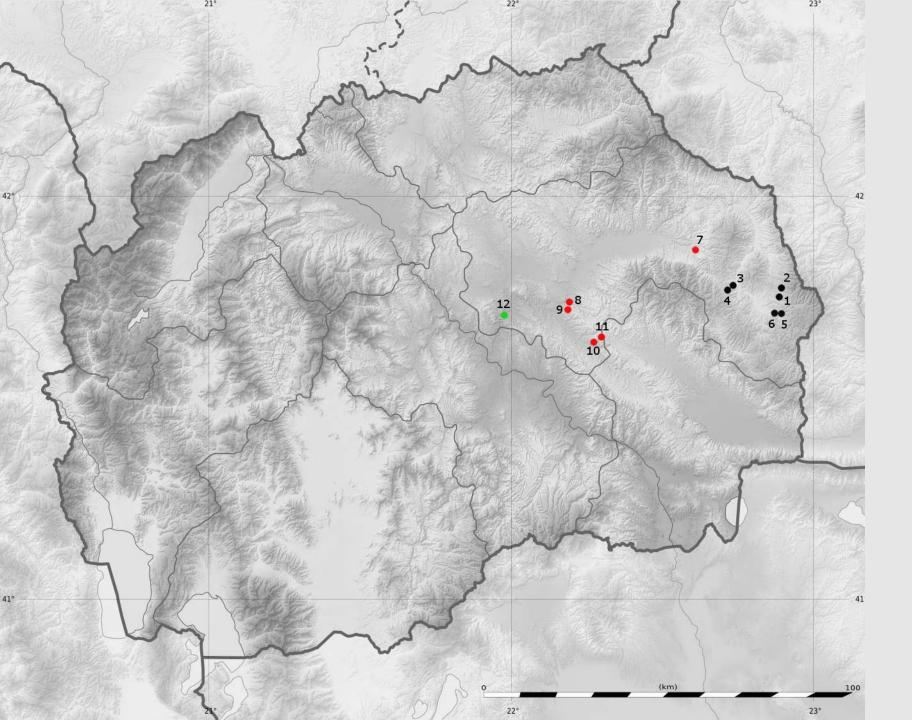






Structure with economic functions in Vrčva, near Brest

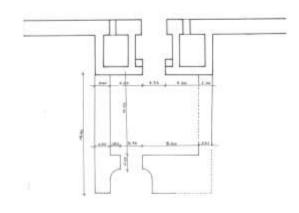
# Damjan, the modern day mine and ancient mining tools




Metallurgy in the Lower Bregalnica valley:

12. Hisar-Crešče

## Porta Principalis







## The Episcopium of Bargala

## Wood-carving fragments from Bargala



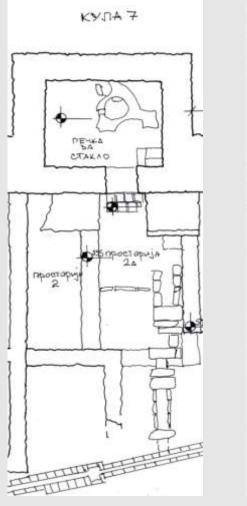


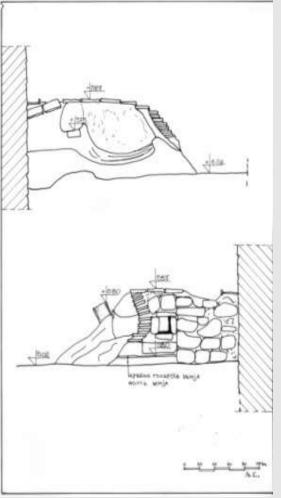


## Wooden pixidae from Gajnov Dol, Konče










## Glass kiln

## Structure of the glass kiln with the openings



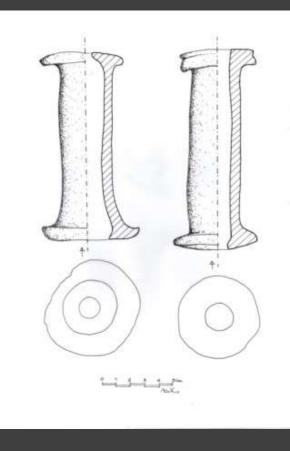
## Additional work areas around the kiln



## Glass fragments







## Ceramic pipes (in situ)

## Two metal pipes for glass blowing

